SOUTHWEST TRANSITWAY



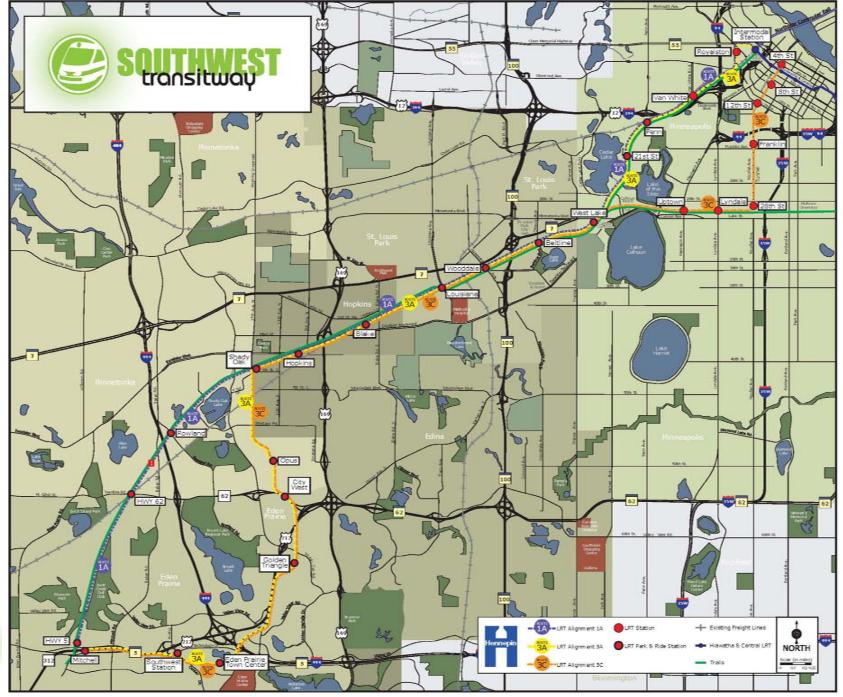
TATION AREA PLANNING



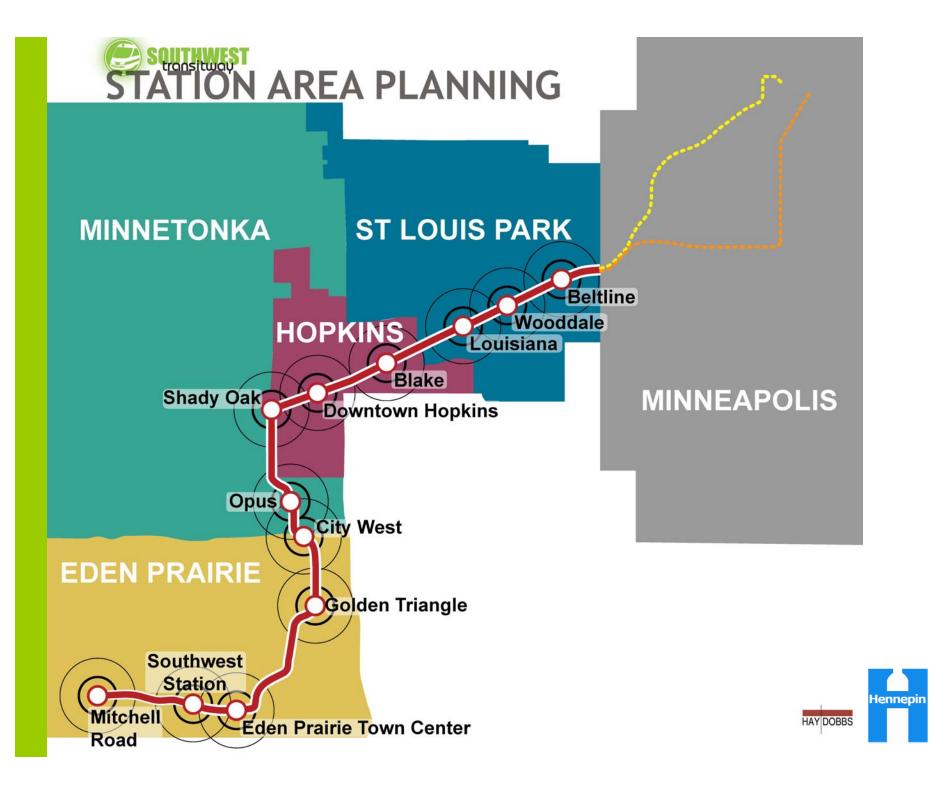
The Southwest Transitway Current Routes and Stations







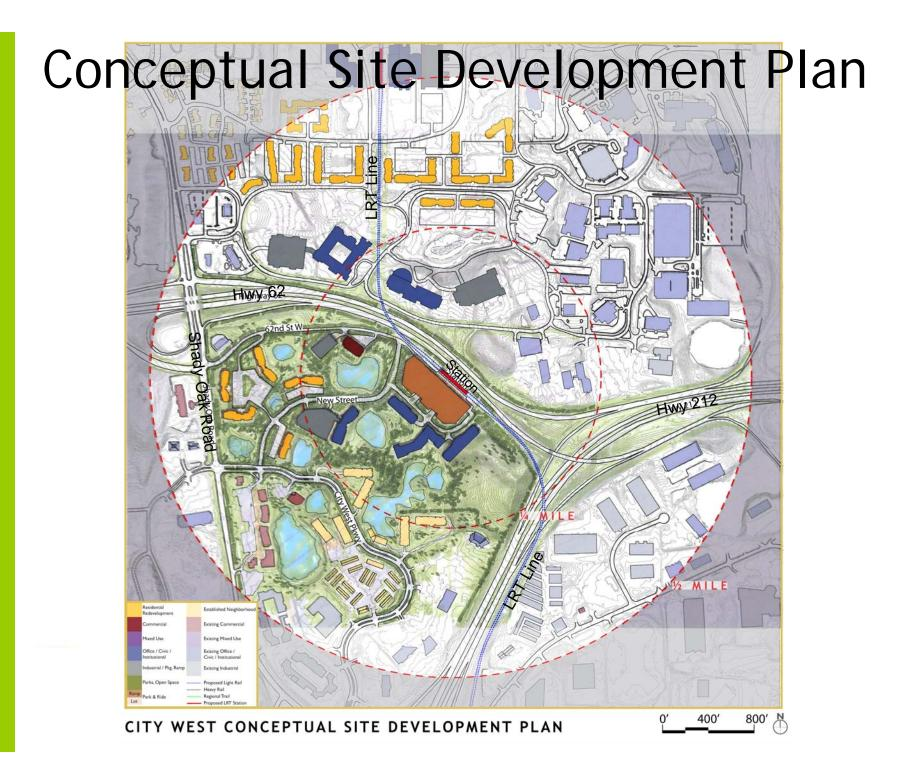
Source: www.southwesttransitway.org



CITY WEST STATION AREA



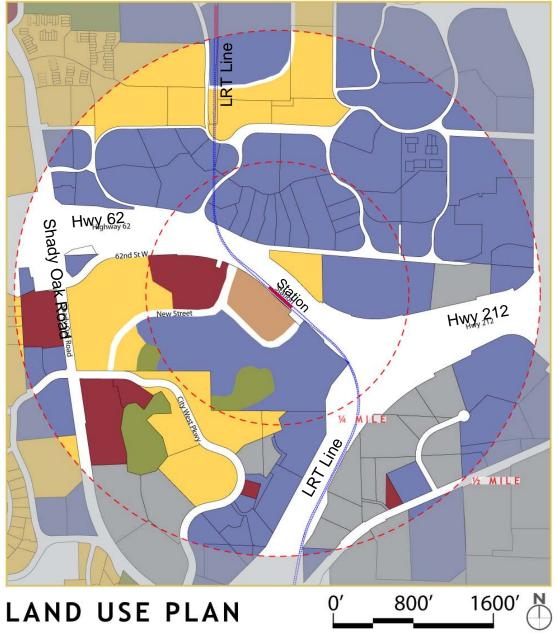




Conceptual Site Development Plan

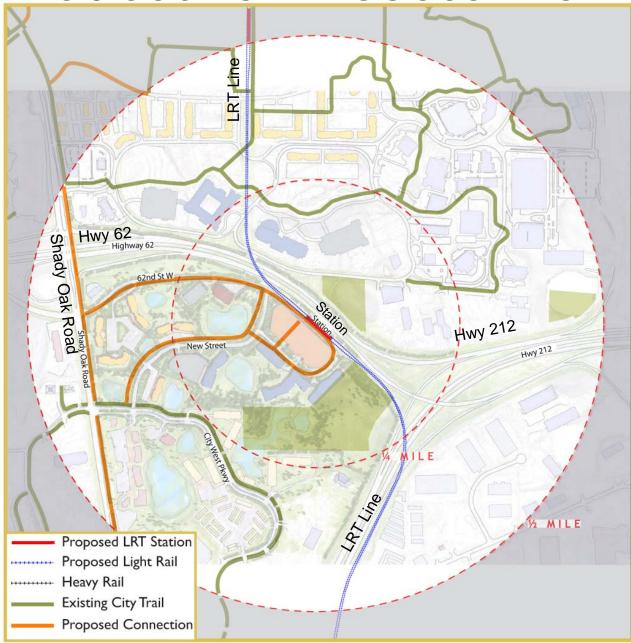


Land Use Plan



	Residential
	Commercial
	Mixed Use
	Office / Civic / Institutional
	Industrial / Pkg. Ramp
	Parks, Open Space
Ramp Lot	Park & Ride
	Proposed Light Rail
+++++++++++++++++++++++++++++++++++++++	Heavy Rail
	Regional Trail
	Proposed LRT Station

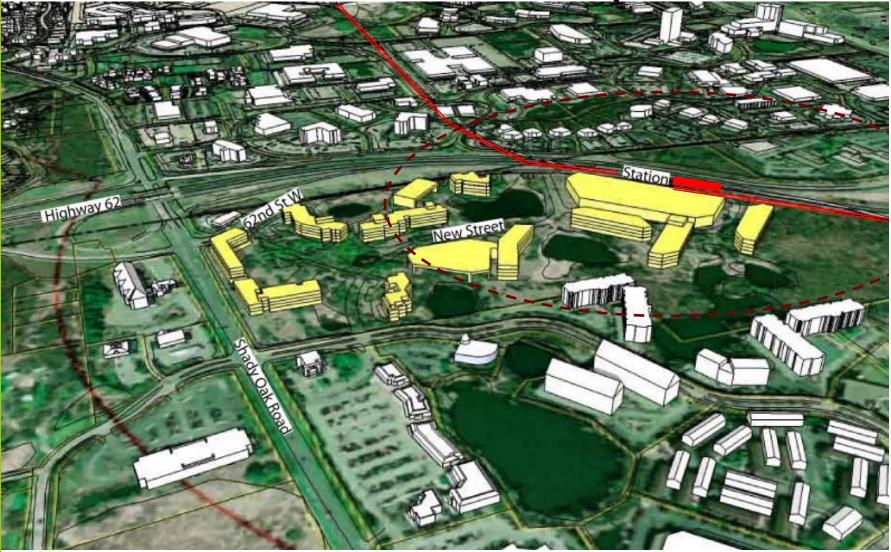
Pedestrian Access Plan



Aerial View of Existing



Aerial View of Proposed







Illustrative View of Proposed



V iew of platform and station at C ity West.



GOLDEN TRIANGLE STATION AREA



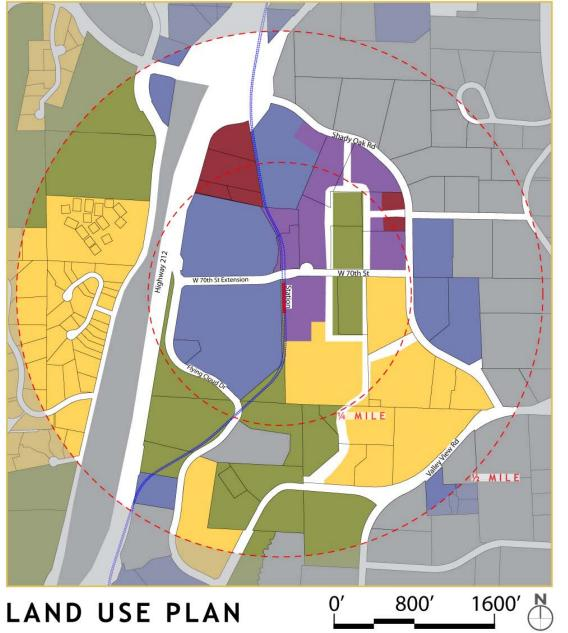



Conceptual Site Development Plan





Land Use Plan

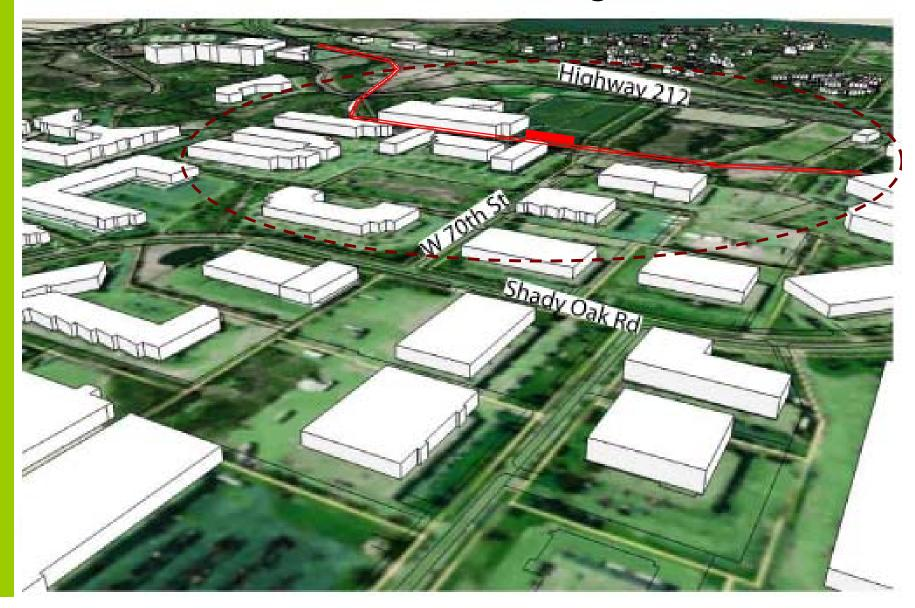




Pedestrian Access Plan



Bird's Eye View of Existing Conditions Looking West







V iew of Golden Triangle Station





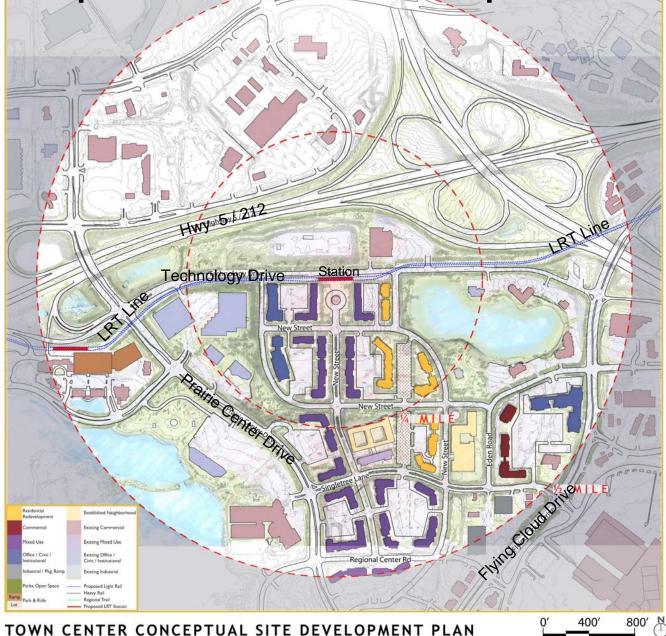


TOWN CENTER STATION AREA





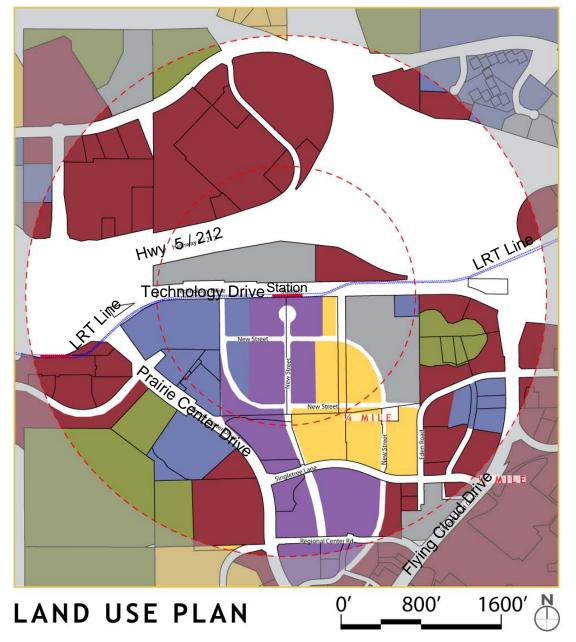
Conceptual Site Development Plan



Conceptual Site Development Plan



Land Use Plan

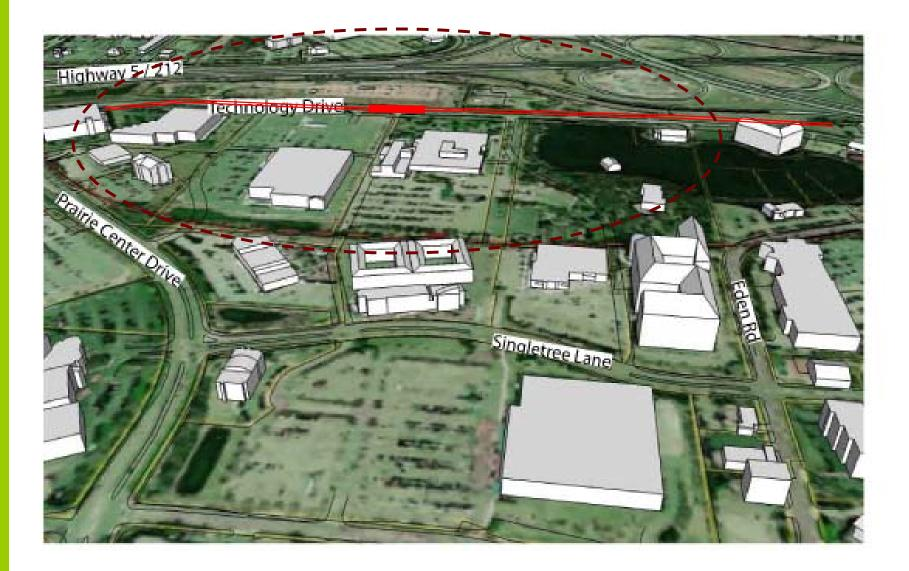




Pedestrian Access Plan



Bird's Eye View of Existing





Looking North towards the Town Center Station



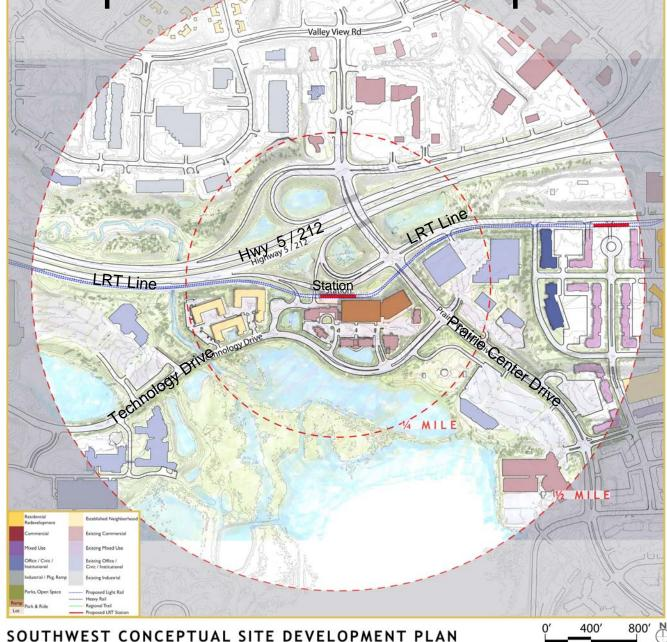
VIEW LOOKING NORTH TOWARDS THE TOWN CENTER STATION.

SOUTHWEST STATION AREA

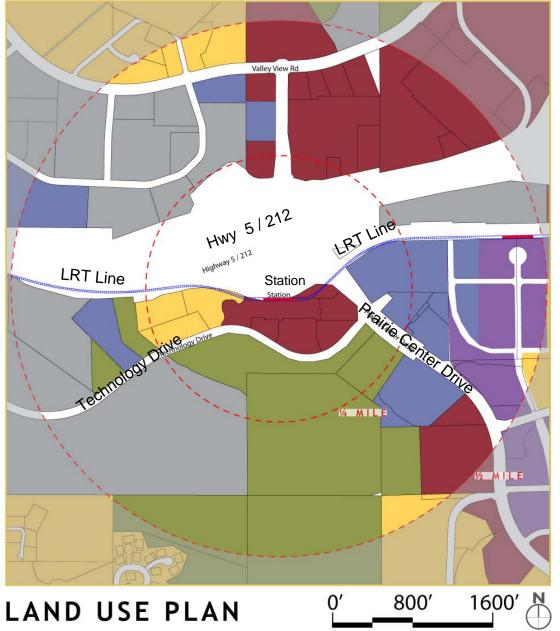




Conceptual Site Development Plan

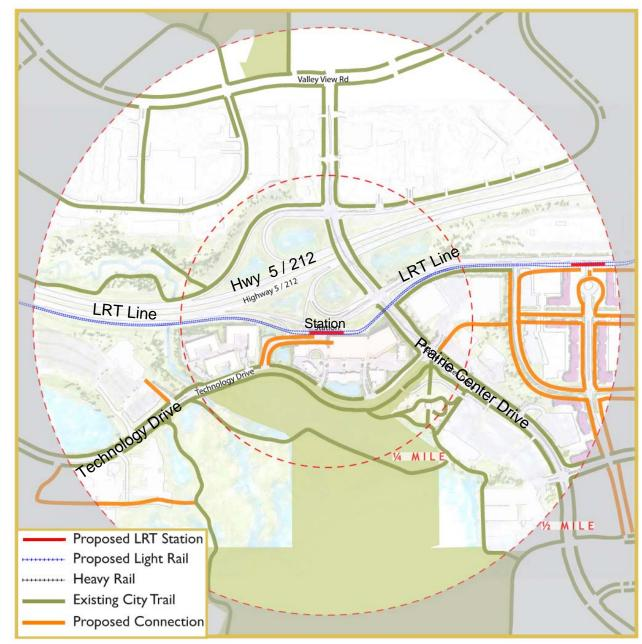


Land Use Plan



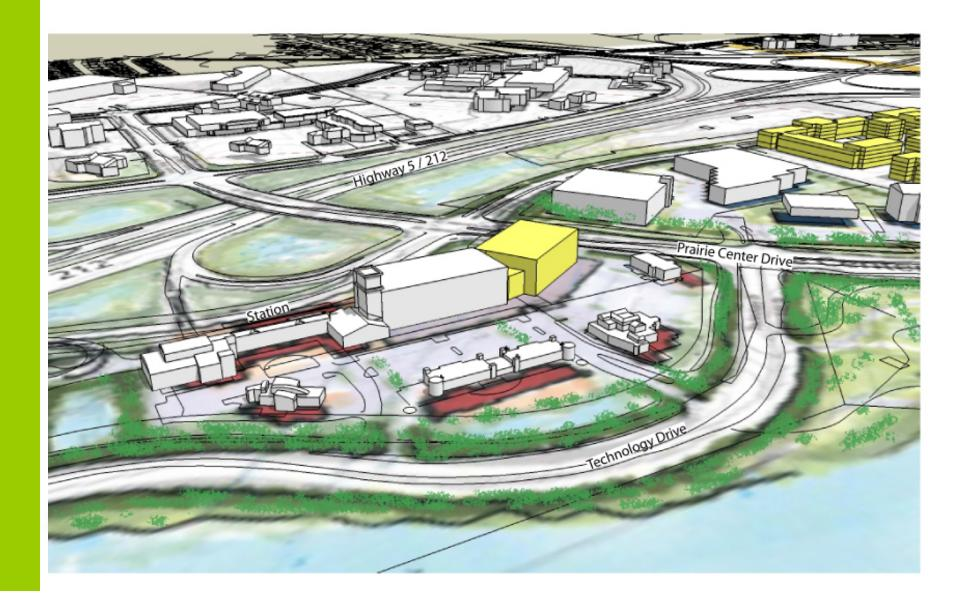
Residential Commercial Mixed Use Office / Civic / Institutional Industrial / Pkg. Ramp Parks, Open Space Ramp Park & Ride Lot ----- Proposed Light Rail ----- Heavy Rail **Regional Trail** Proposed LRT Station

Pedestrian Access Plan



Bird's Eye View of Existing





View of Expanded Southwest Station Parking Ramp

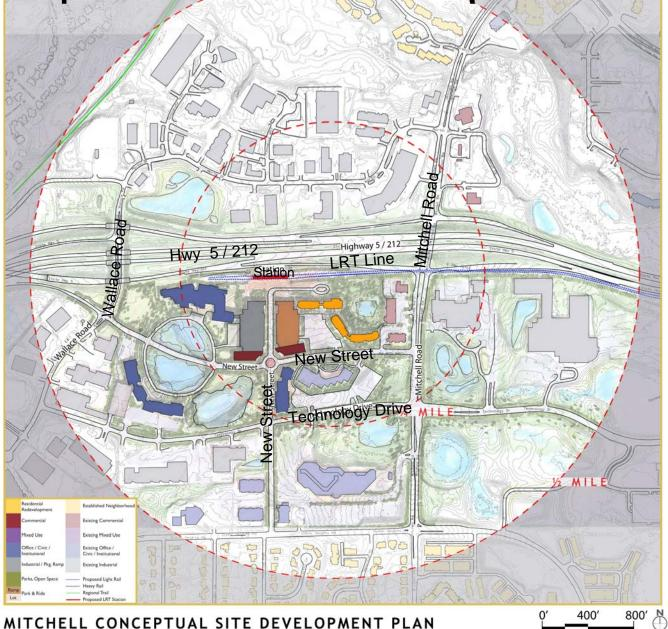


MITCHELL STATION AREA

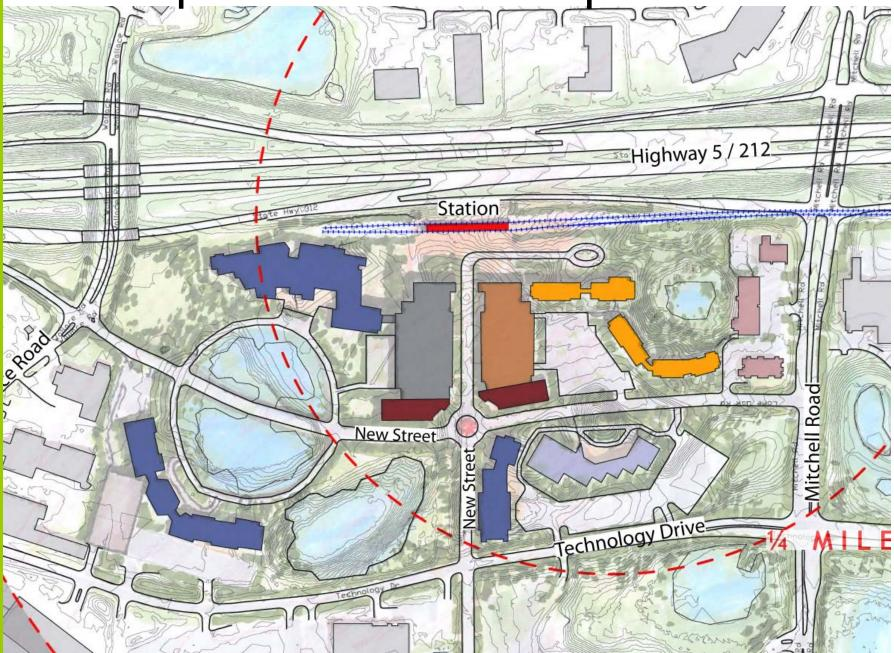




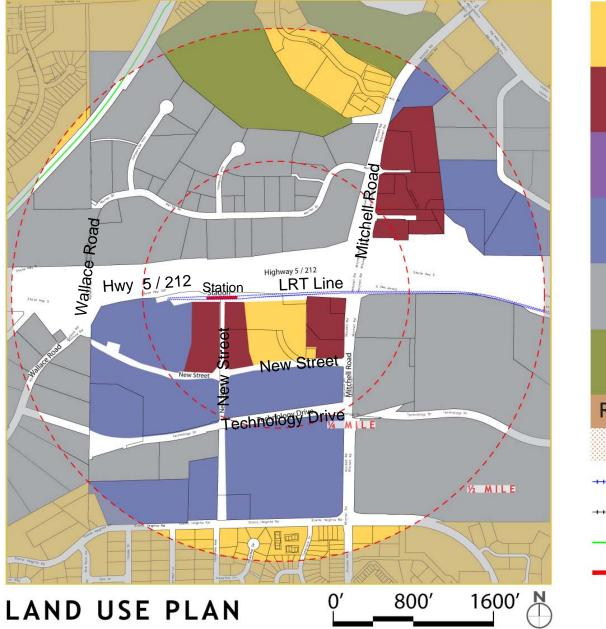
Conceptual Site Development Plan




Conceptual Site Development Plan

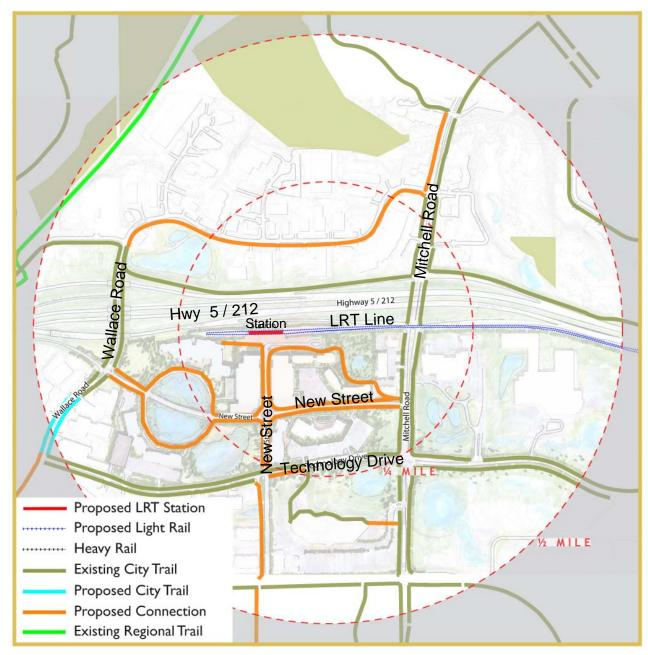


Land Use Plan





Pedestrian Access Plan



Bird's Eye View of Existing





Mitchell Station Looking East



ILLUSTRATION LOOKING EAST AT MITCHELL STATION.

Mitchell Station Corporate Campus



Thank you



