



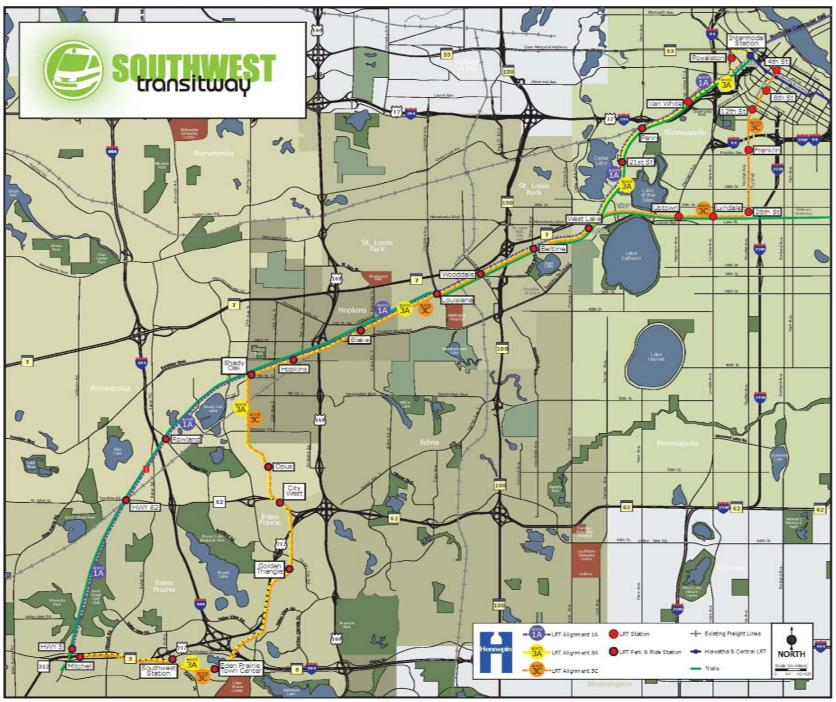




## The Southwest Transitway Current Routes and Stations









Source: www.southwesttransitway.org



#### BELTLINE STATION AREA





## Principles

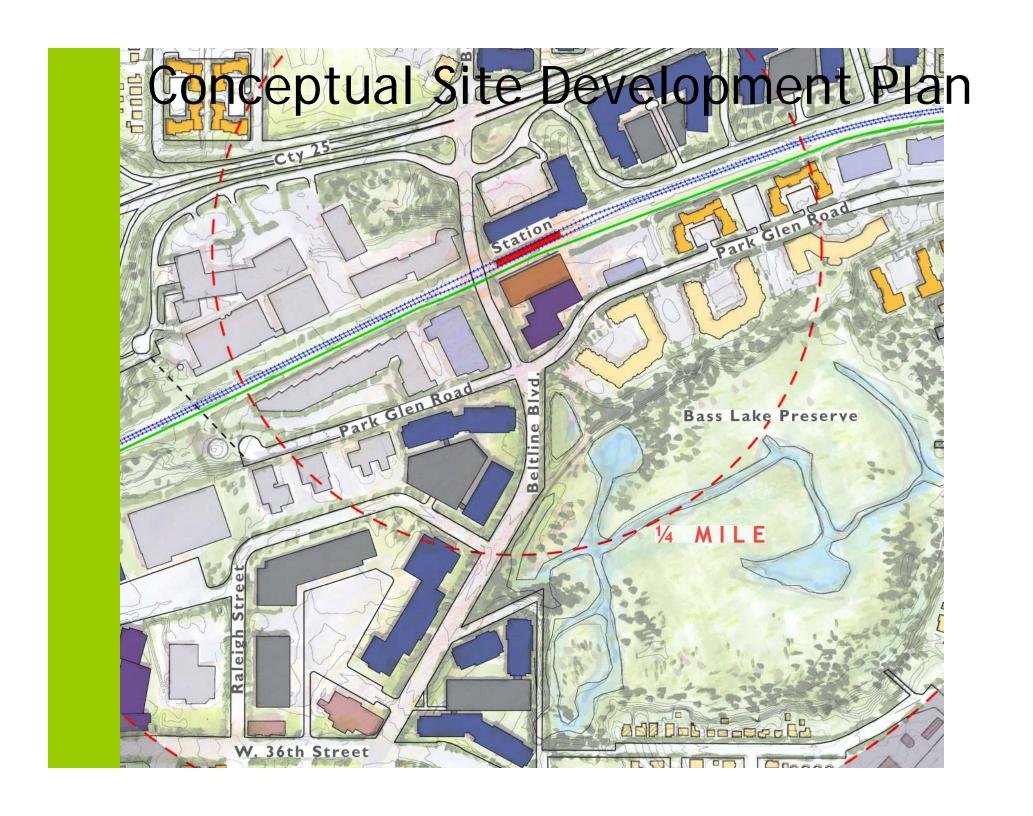
- Continue to support businesses and jobs
- Improve pedestrian connections
- Connect west to Wooddale and south to
- **Excelsior Boulevard**
- Connect to trails and natural features



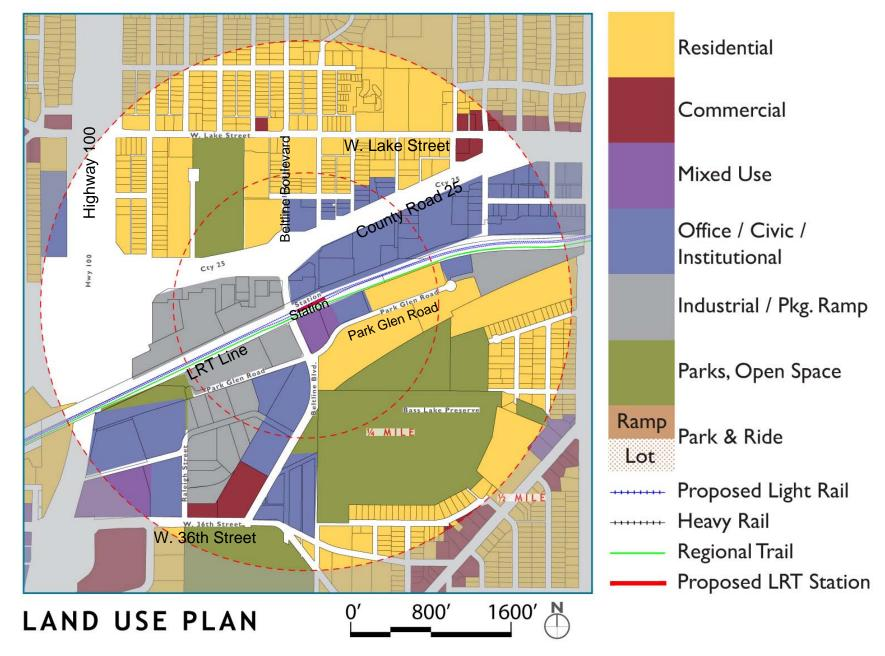


Conceptual Site Development Plan





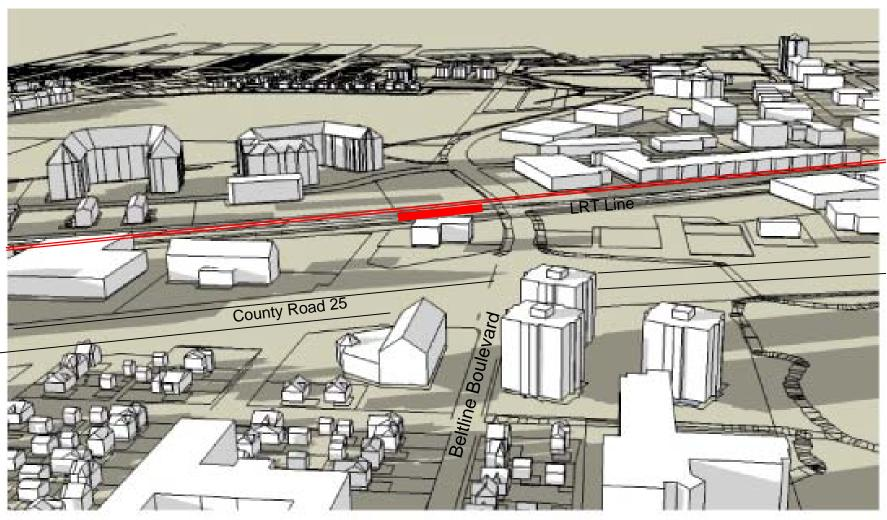
#### Land Use Plan



#### Pedestrian Access Plan



## Looking South View of Existing









## Looking South View of Proposed







## Illustrative View of Proposed




RENDERING LOOKING SOUTH DOWN BELTLINE BLVD. TOWARDS THE BELTLINE STATION--BASS LAKE IN BACKGROUND.





# Beltline Transit Plaza and Park-and-Ride Lot







#### WOODDALE STATION AREA





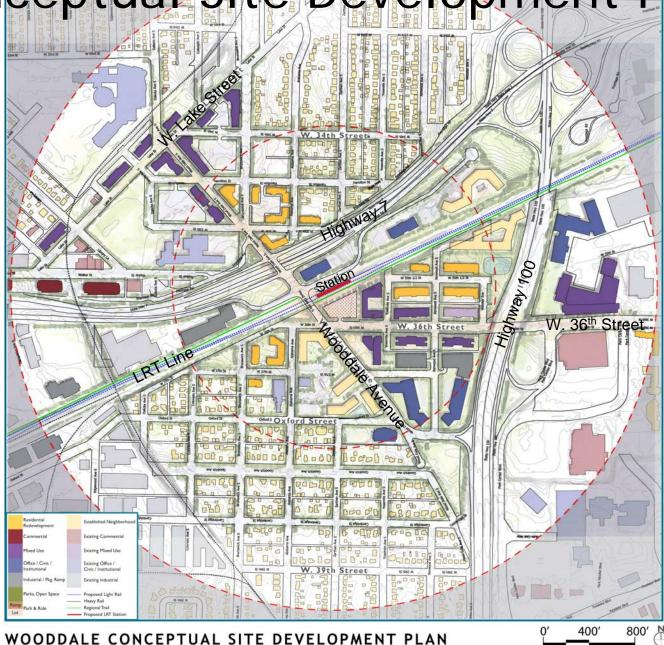
## Principles

Create more energy and density
Create more pedestrian oriented
environment near station
Develop more housing and retail
Limit Park and Ride parking

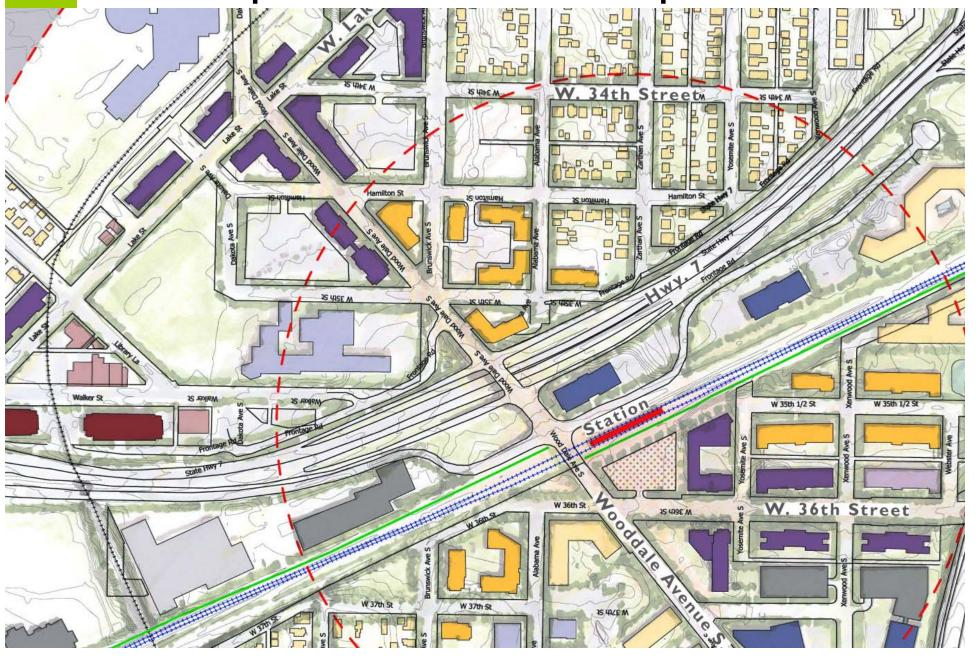




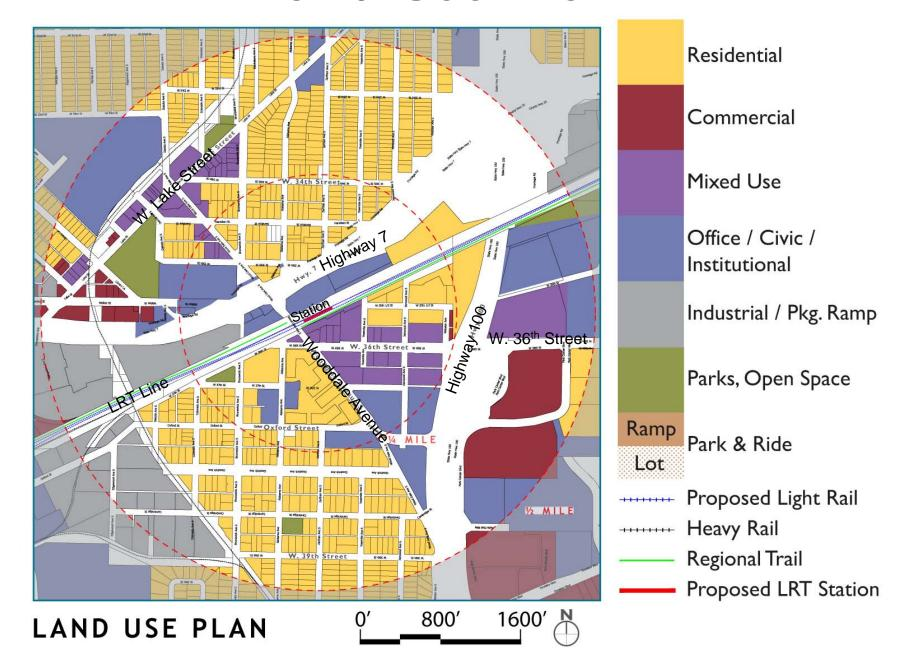
Conceptual Site Development Plan



#### Conceptual Site Development Plan



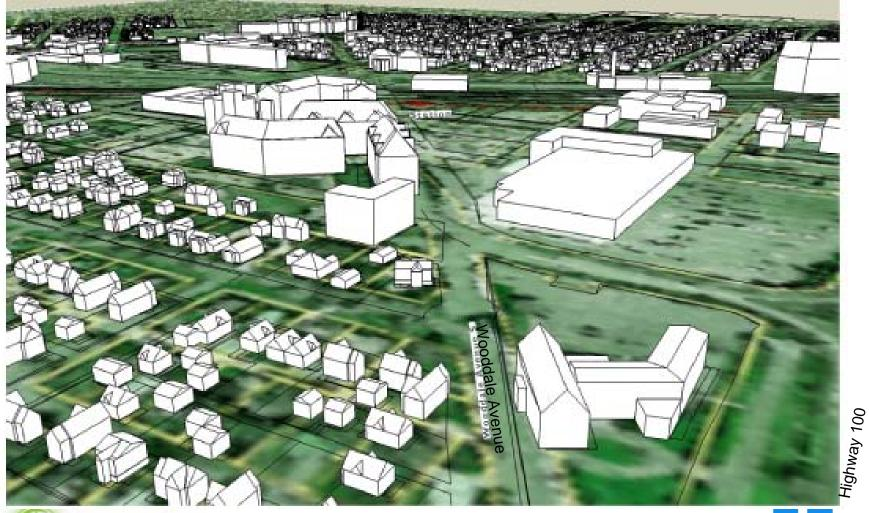
#### Land Use Plan



#### Pedestrian Access Plan



## Bird's Eye View of Existing Conditions Looking Northwest









## Bird's Eye View of Proposed







#### Wooddale Transit Plaza



VIEW OF PROPOSED WOODDALE STATION TRANSIT PLAZA





#### LOUISIANA STATION AREA



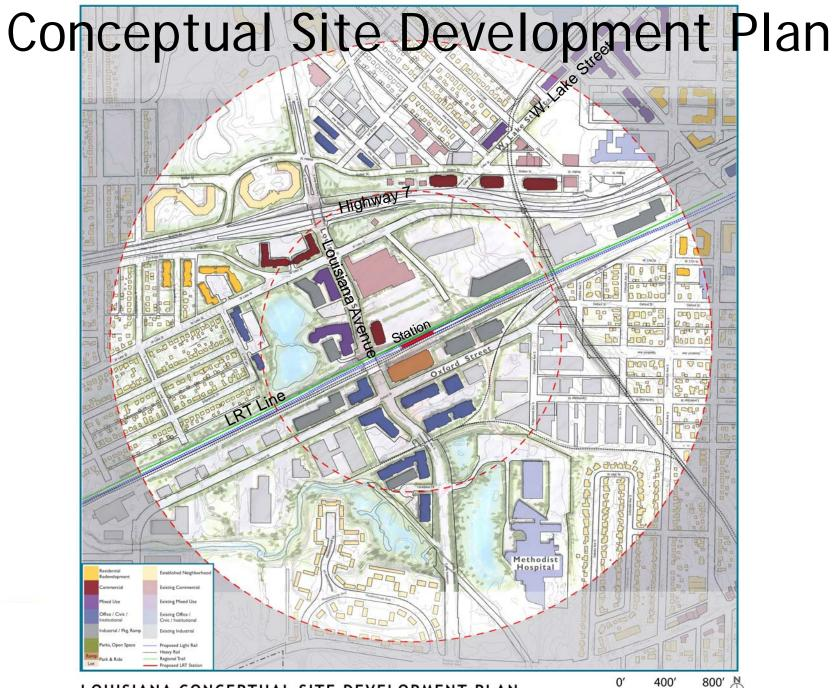


## Principles

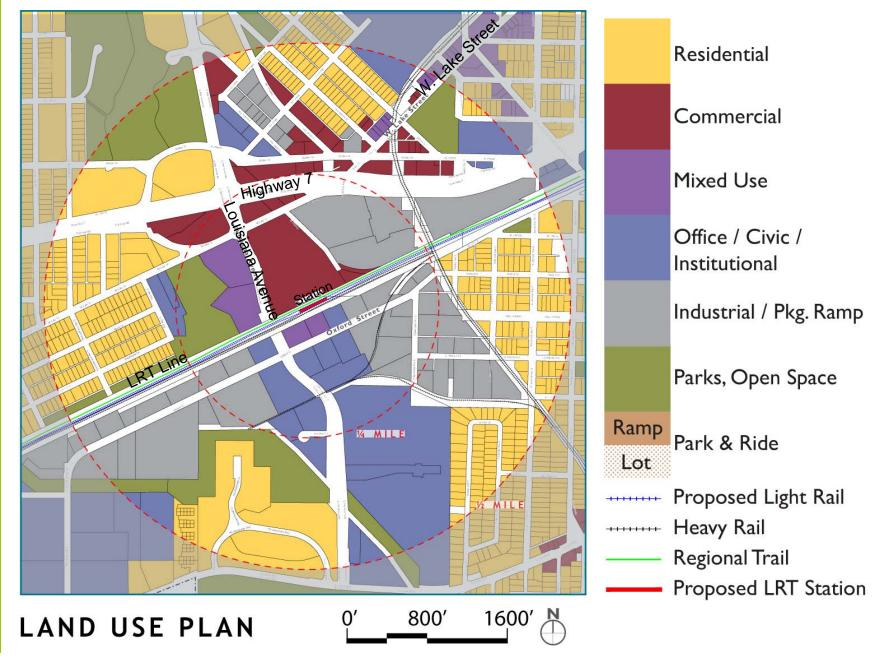
Create a healthcare centered destination
Create more pedestrian connections
between Hwy 7 and Methodist Hospital
Address Multi-modal access
Incorporate Park and Ride parking



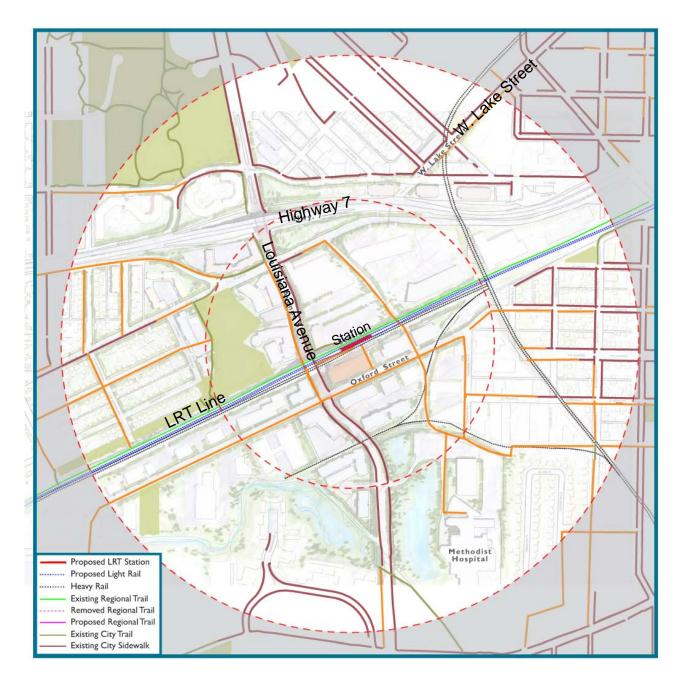




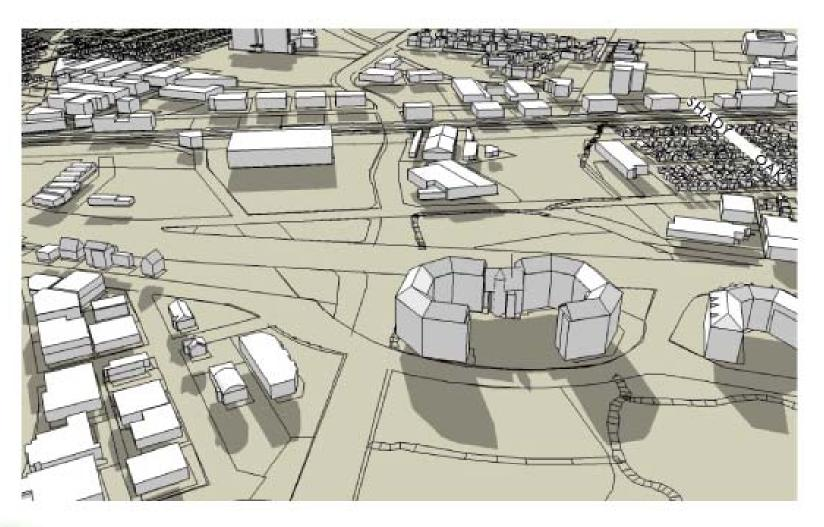
#### Land Use Plan



#### Pedestrian Access Plan



## Bird's Eye View of Existing







## Bird's Eye View of Proposed







#### Louisiana Station Looking Southeast







## Louisiana Station Long Term







#### Thank you



