

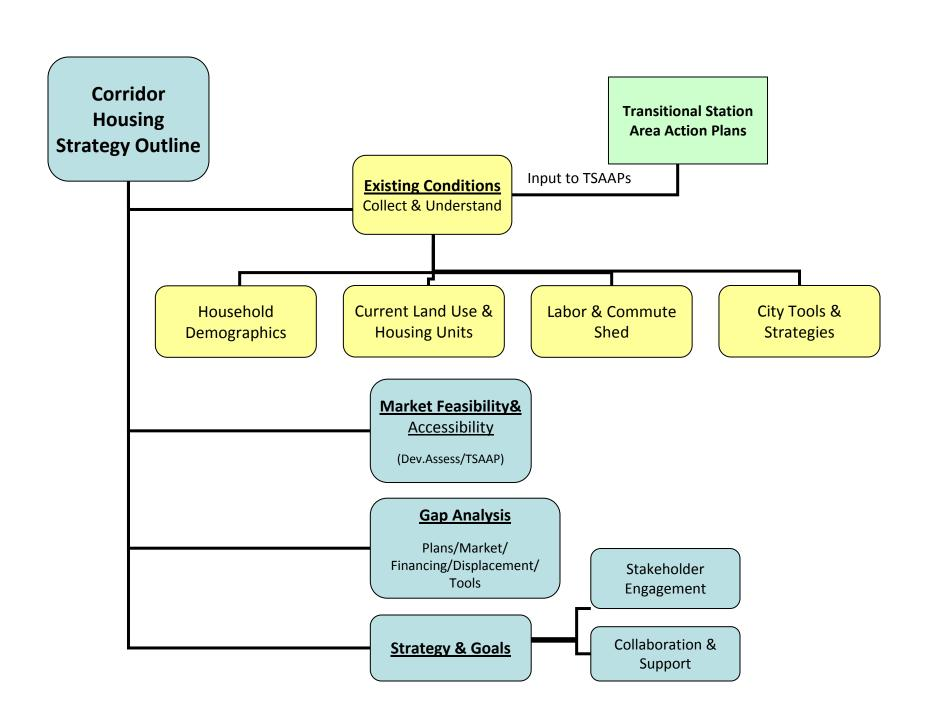
# Project Funding Applications in Support of 2012 Workplan Items

Southwest LRT Community Works Steering Committee February 16, 2012

## Southwest LRT Community Works

#### Grant Request

- What: Corridors of Opportunity Local Implementation Capacity (LIC) grant
- Funding Available: \$953,000 total
  - site-specific pre-development \$714,750
  - general pre-development \$238,250
- **Request:** \$25,000 support Southwest Corridor Housing Analysis
- Lead Applicant: Hennepin County (on behalf of Southwest LRT Community Works)
- Timeline: Application due March 8, 2012, Awards May 2012

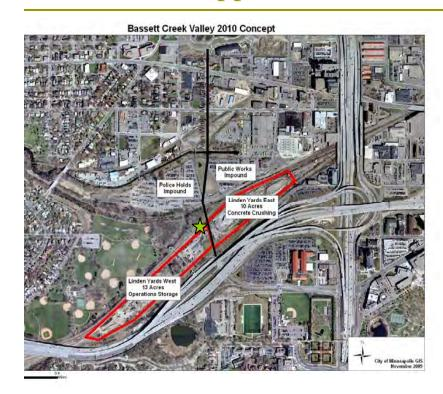




#### Minneapolis Project

## Linden Yards West Development

LCDA TOD application for the Van White Station Area



Bridge construction, development, light rail, and a potential rail layover facility are each being planned independently

#### Issues:

- No access between Van White Bridge and Linden Yards
- Space constraints may impact development options

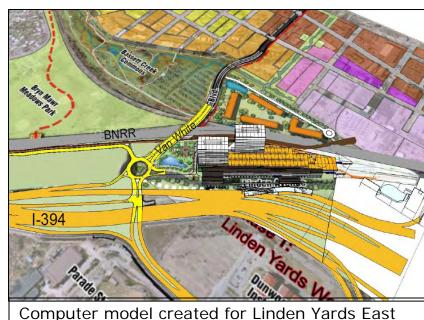


# Linden Yards West Development

LCDA TOD application for the Van White Station Area

#### Project Goals:

- To bring together various project elements (bridge, development, etc) to ensure that all can function together.
- Update development plans
- Develop conceptual engineering and a computer model to further understand how the pieces fit in the station area.



Computer model created for Linden Yards East with a previous LCDA grant



#### St. Louis Park Projects

# Ellipse 2 (e2)

Beltline LRT Station Devlopment Area Funding requested (\$253,000):

LCDA Development Grant

- Geotechnical investigation
- □Soil remediation / removal
- □Stormwater management construction





#### Louisiana Ave. Station Area

Louisiana LRT Station Development Area

Funding requested (\$1.9 mil):

LCDA Development

- Site acquisition

LCDA Development

- Trail construction

TBRA Investigation

- Geotechnical exploration



### Walker / Lake Redevelopment Area

Louisiana LRT Station Development Area

Funding requested (\$40,000):


- **LCDA** Pre-development
  - Stormwater planning





#### **Hopkins Project**

# SW LRT Downtown Hopkins Station





#### Site Plan - 8th Avenue Corridor Project - Phase I





Proposed Municipal Shared Parking Lot Project fimd request: -Acquisition of Snyder site -Phase 1 for entire site -Demo for Snyder site



8<sup>th</sup> Avenue Streetscape <u>Project fund request:</u> -Streetscape Design



Park Nicollet Redevelopment <u>Project fund request:</u> -Clean-up

-Demolition



Phase II Project Sites Project fund request: -None



N



Hopkins Station



#### Minnetonka Project

#### **Opus Systems Analysis**

- -\$100,000 LCDA TOD pre-development
- -Analyze Opus transportation and infrastructure systems
- -Prepare the city for the public and private investments
- -Analysis of:
- Traffic (outside of PE and TSAAP scope) related to LRT and redevelopment
  - Trail and pedestrian connections
  - Soil testing and other structural stability analysis
  - Connections from Highway 62 into Opus





#### **Opus Systems Analysis**



Bridges, infrastructure from 1970s. Can it handle redevelopment and LRT?





Lack of connections from trails to businesses and housing. How can we connect existing and new development to the extensive system already in place?





#### **Eden Prairie Project**

# LCDA Pre-Development Town Center Stormwater Analysis

**Amount Requested:** \$45,000

#### A Need for Stormwater Analysis:

Adopted Town Center TOD redevelopment plans have been deterred by lack of stormwater management facilities in the area.

#### A Two-Phased Approach Will Be Pursued:

Based on TOD development plans, a Feasibility Study will identify potential locations where multi-purpose stormwater management facilities can be constructed within a one-half mile radius of the proposed station. Several specific areas will be selected, analyzed and conceptually designed in order to determine costs to accommodate TOD redevelopment initiatives.

A Stormwater Management Guide for Redevelopment will establish a set of stormwater management criteria specific to multi-purpose facilities. The Guide will inform and assist developers in designing innovative, green BMPs for use within the Station Area while facilitating transit-oriented development objectives.

#### LCDA Pre-Development Town Center Stormwater Analysis

