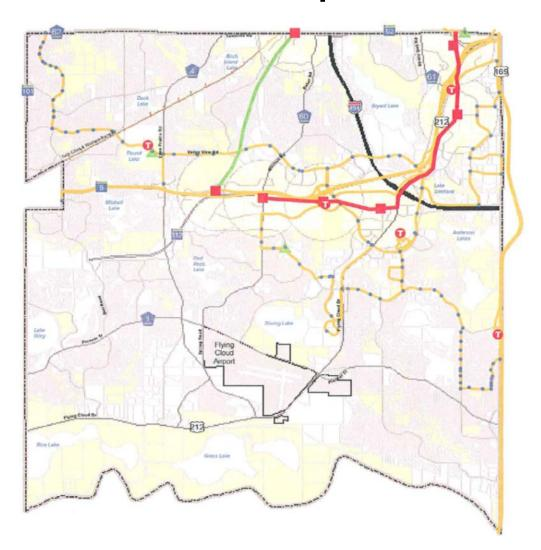
# CITY WEST STATION



#### Route and Station Location Comprehensive Plan



City West

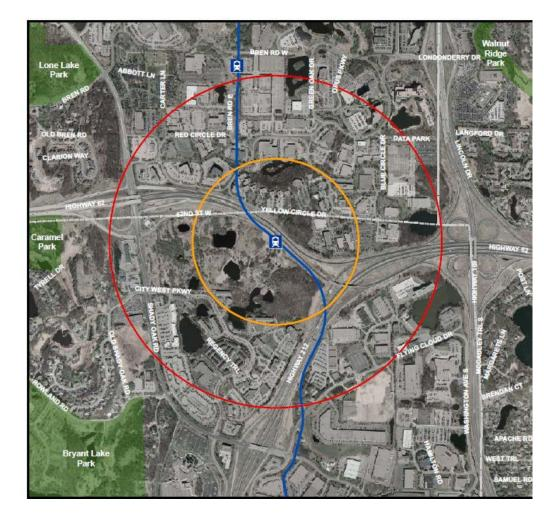
Golden Triangle

**Town Center** 

Southwest

Mitchell

#### **TIA Map and Land Use Statistics**

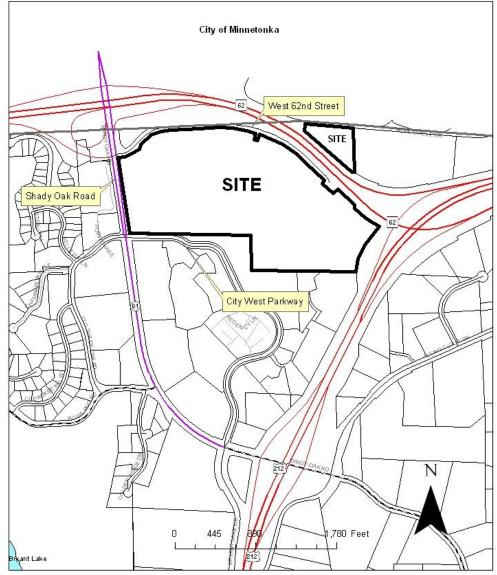


•374 High density owner occupied townhouses and condos

•50,000 Sq. Ft. Retail

•750,000 Sq. Ft. Office/Industrial

# **UHG Location Map**



# **UHG** Aerial Map





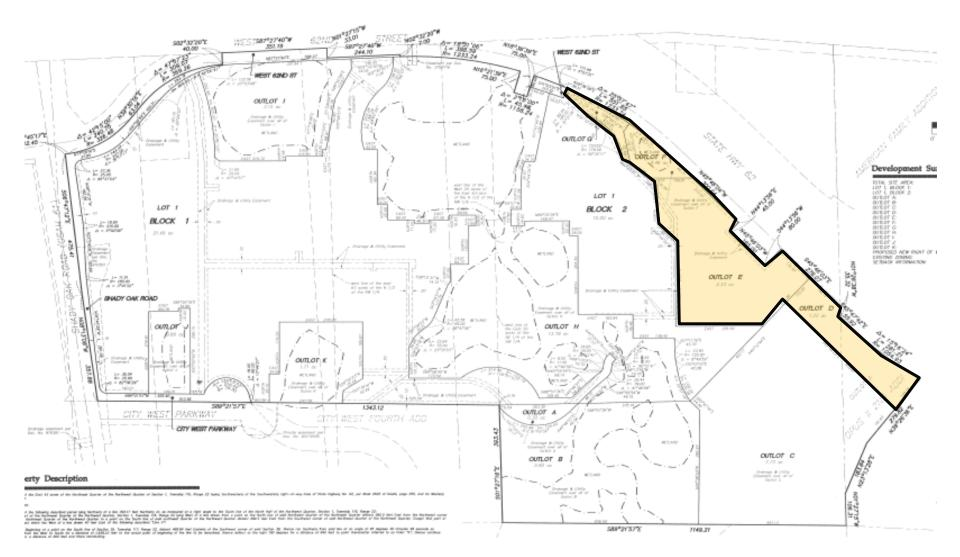
- •1,481,700 square feet of office
- •6700 Jobs

•5 acres of land dedicated for LRT Station, Park and ride

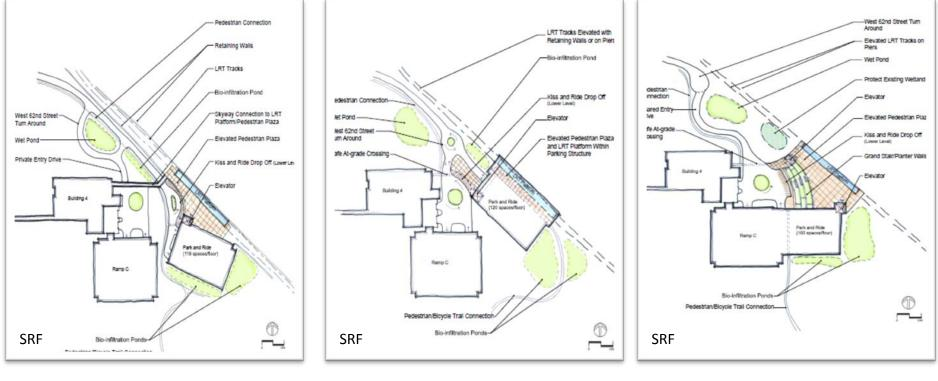
•Phase 1 construction beginning in spring of 2012

- •Full occupancy by 2016
- •TDM Plan

#### UHG—Outlots Dedicated for LRT



# Station Concepts by SRF



Concept 1

Concept 2

Concept 3

### **UHG Sidewalks and Trails**



#### **UHG Road Improvements**

