# Welcome to the Sunset Drive open house!

February 23, 2023

The meeting will begin shortly...



#### Sunset Drive reconstruction County Road 51 in Spring Park

Virtual presentation Amber Klein, P.E., project manager for design





Stay on mute during the presentation Use the chat We will address box your questions after the presentation



### Today's presentation

- Project overview
- Project goals
- Engagement to date
- Roadway design options
- Key corridor locations
- Open discussion



### Project overview



### Overview

Sunset Drive (County Road 51) between Spring Street and Shadywood Road (County Road 19)



Partnering with Spring Park, Orono and Three Rivers Park District







### Sunset Drive today



2,750 cars per day



Roadway and underground utilities nearing end of service lives



Dakota Rail Trail and Thor Thompson Park used for recreation



Lacks curbs and gutters to manage stormwater



Not well suited for people walking, biking and rolling



#### Sunset Drive at Rockvam Boat Yards

#### Sunset Drive at Dakota Rail Trail crossing

#### Sunset Drive at Thor Thompson Park


#### Sunset Drive at Lord Fletcher's

and 1

### Project goals









Update aging roadway and underground utilities

Improve traffic flow and roadway function at key intersections Enhance features for people walking, biking and rolling, including traffic calming at key crossing locations

Improve trail access for present and future needs



Sunset Drive reconstruction

### Anticipated project schedule







### Engagement to date







### What we've heard

Speed is a concern. Traffic calming measures are needed.

Desire for a trail or sidewalk along Sunset Drive, as well as connection to Dakota Rail Trail. Desire for additional lighting.



Hennepin County

### What we've heard

#### **Concern for blind corners.**

Desire to move power lines underground. Desire for roundabout at Shadywood Road and Sunset Drive intersection.

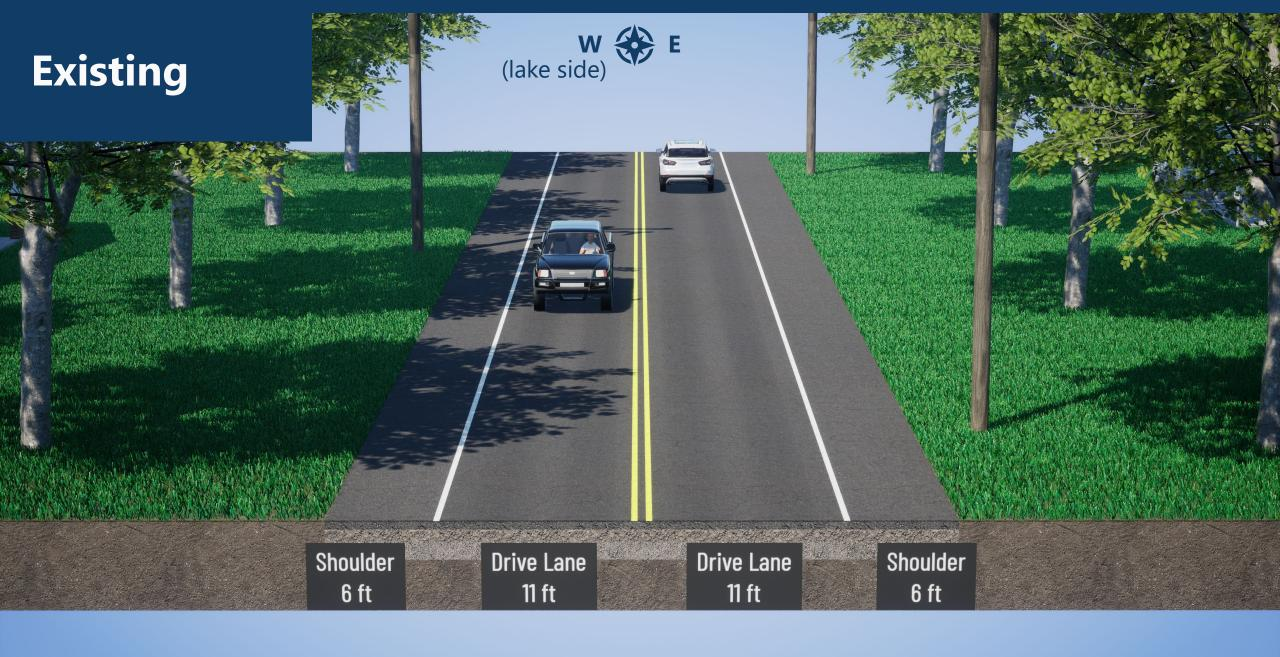


Hennepin County

### Design options

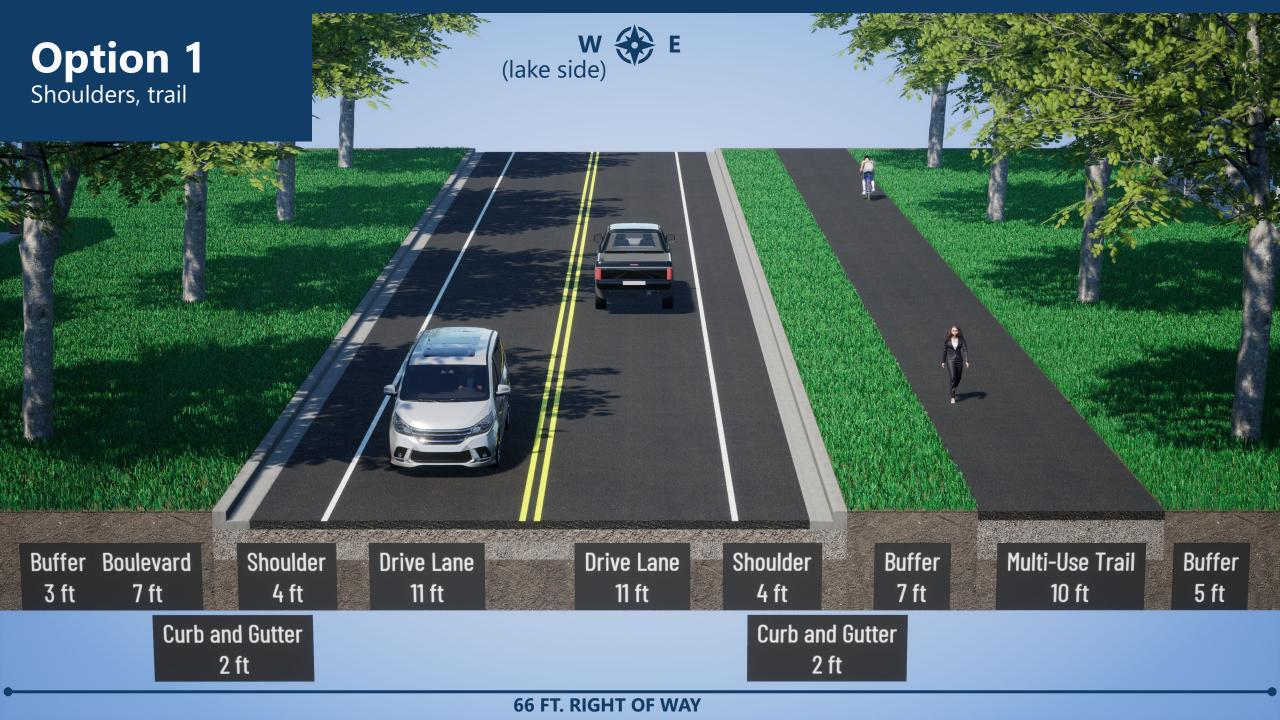


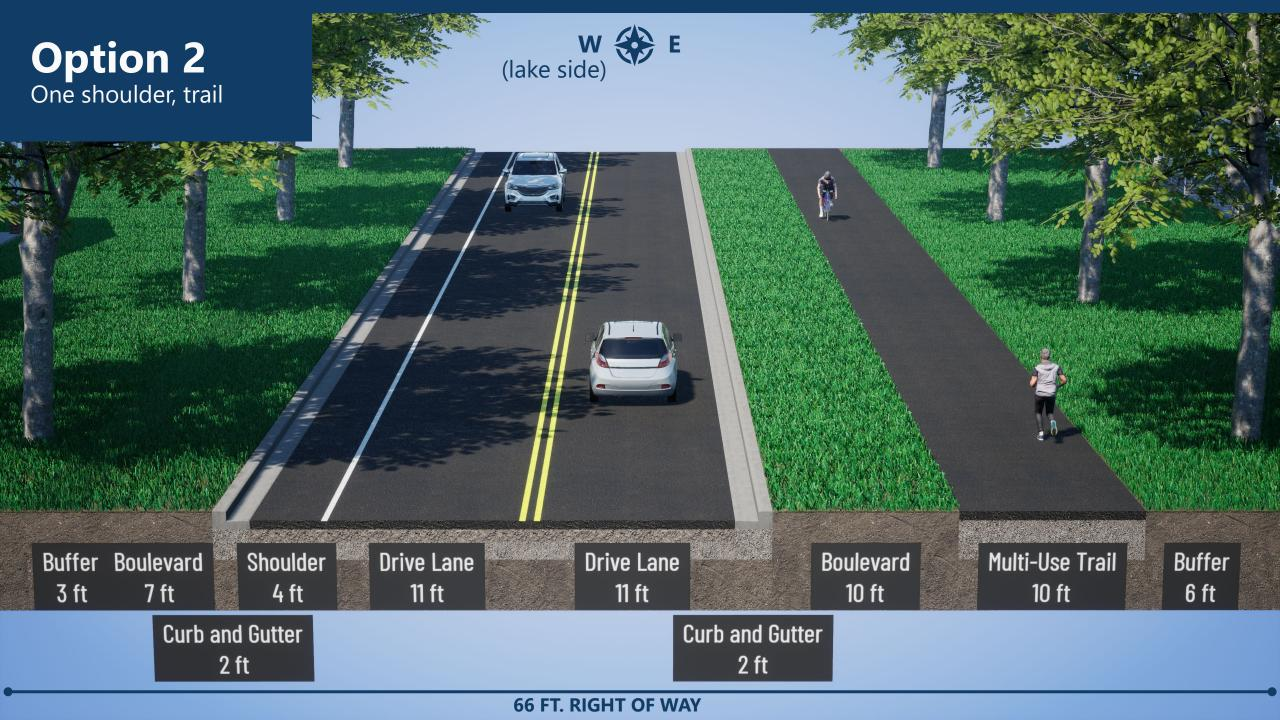
Hennepin County

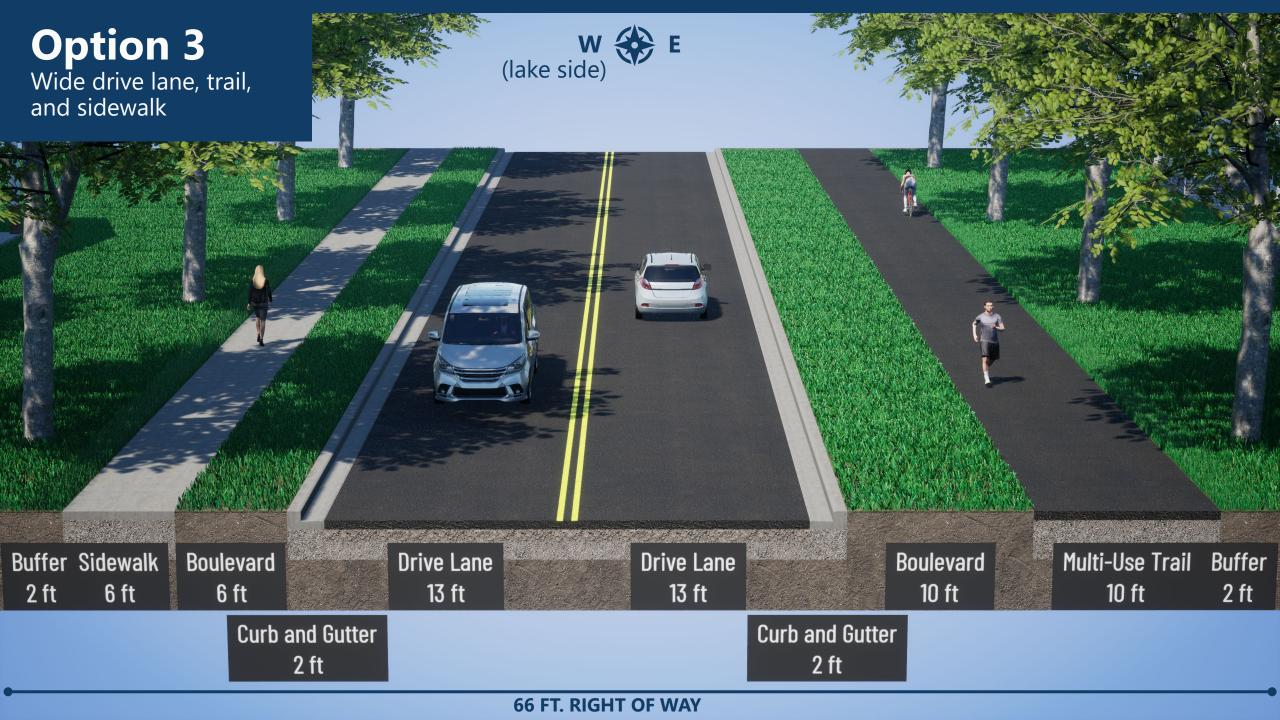


Hennepin County

66 FT. RIGHT OF WAY







### A closer look at key areas






Sunset Drive reconstruction

#### Sunset Drive at Dakota Rail Trail

- Enhanced pedestrian crossing across Sunset Drive
- Curved trail realignment to slow approaching bikers and walkers






#### Sunset Drive at Thor Thompson Park

- New trail near park
- ADA ramps





#### Sunset Drive at Lord Fletcher's

 Enhanced pedestrian crossing across Sunset Drive






#### Sunset Drive Shadywood Road

- Turn lane from Shadywood Road to Sunset Drive
- Roundabout





### Your feedback helped shaped these designs

- Provides a safer space for people walking and biking
- Design encourages slower speeds
- Relocates power lines underground



#### Open discussion Raise your hand or use the chat box



#### Take the survey before March 31 Scan the QR code or visit the website





### Questions or comments?

transportation@hennepin.us 612-348-8448

#### Amber Klein amber.klein@hennepin.us

### Use the comment map at www.hennepin.us/sunset-drive



Sunset Drive reconstruction

How to stay connected hennepin.us/sunset-drive transportation@hennepin.us 612-348-8448





Don't forget to sign up for email updates on the website!

## Thank you for viewing this presentation!





Don't forget to sign up for email updates on the website!