

Minnetonka Boulevard reconstruction

Open house – October 2022



How did we get here?

The project team used input gathered from the first phase of engagement to create and refine concepts for the corridor.

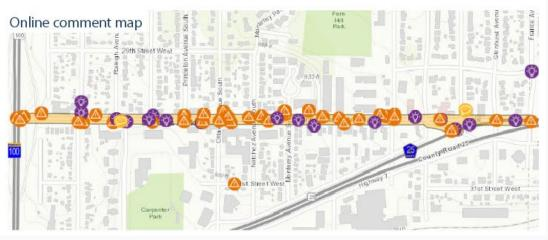












Multi-use trail on both sides

What concepts were considered?

Two-way raised bike lane

On-street striped bike lane

On-street striped bike lane with delineators

On-street bike lane separated from traffic with curb

Off-street one-way dedicated bike lanes with sidewalks

Off-street two-ways raised bike lanes on one side outside of sidewalk

On-street/off-street hybrid

Sidewalk with grass boulevards on both sides with no dedicated bike lanes

Concepts considered

Of the concepts listed to the left, only two – the multi use trail on both sides and the two-way raised bike lane – met project goals

Project goals & considerations



Equitable, safe, and health-promoting community for all residents and visitors



Safe and high-quality pedestrian facilities



Safe and connective bicycle infrastructure



Continued and improved high-quality transit service



Robust, sustainable, and inviting public realm

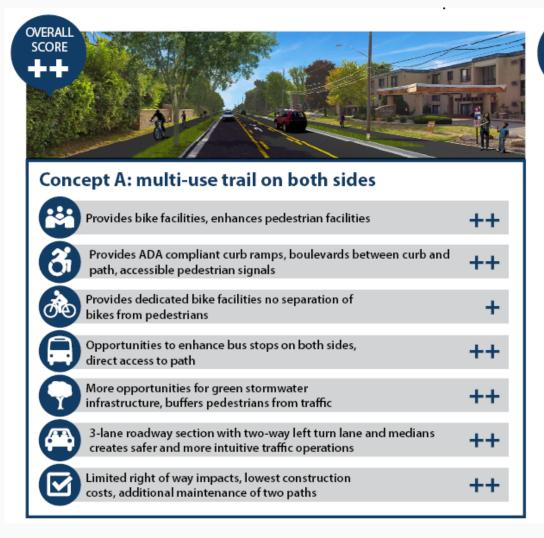


Safe vehicle traffic operations

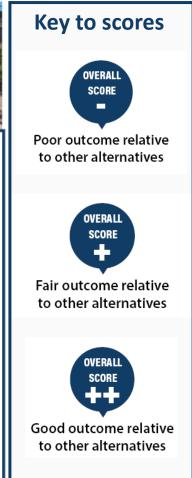


Sustainable and implementable plan

Evaluation matrix: Concept A and Concept B







Preferred alternative



Project priorities

Hennepin County – this project aligns with the goals in their 2040 Comprehensive Plan:

- Create a transportation system that protects and enhances the environment
- Preserve and modernize our transportation system
- Improve safety, reliability and comfort for all transportation users
- Provide affordable transportation choices and convenient access to destinations
- Improve our transportation system to enhance quality of life, health, livability, and competitiveness

St. Louis Park – this project aligns with the city's Connect the Park initiative

 Connect the Park is the city's implementation plan to create more bikeways, sidewalks and trails throughout the community



Project timeline





Existing Minnetonka Boulevard and County Road 25



Proposed Minnetonka Boulevard and County Road 25





Minnetonka Boulevard and County Road 25

Existing Condition

- Driver confusion for westbound vehicles at France Avenue
- Minnetonka Boulevard is used as a commuter route and shortcut to Highway 100
- Safety issues and high crash rates at traffic signals and intersections between Minnetonka Boulevard, Highway 25, and local streets
- Lack of parking between Huntington and France

Proposed Improvements

- + Removal of one-way segment between Inglewood and France creates a local street with additional parking
- + Driver confusion is removed for westbound vehicles at France Avenue
- + Reduces potential for Minnetonka
 Boulevard to be used as a shortcut to
 Highway 100
- One consolidated intersection for Minnetonka Boulevard and Highway 25
- + Improved access and safety for all modes